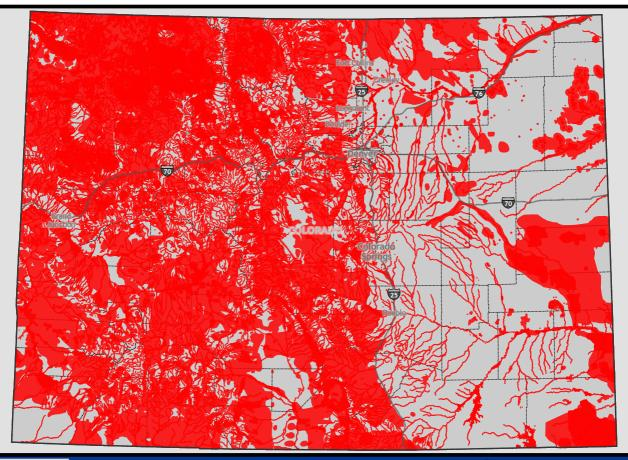
Colorado Oil & Gas Conservation Commission Rules of Practice & Procedure

Appendix VII: High Priority Habitat Maps



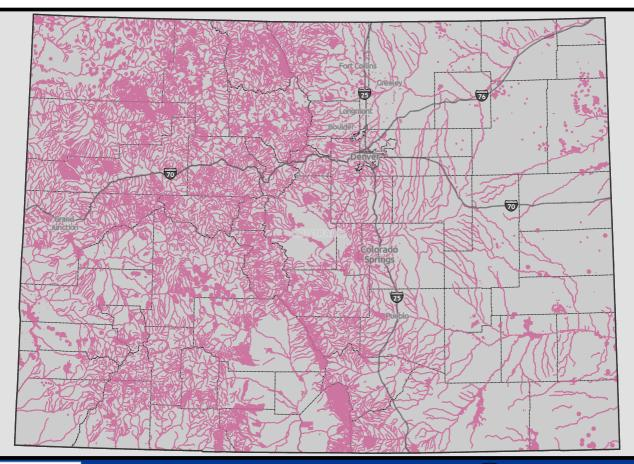


Appendix VII. High Priority Habitat Maps All High Priority Habitats 1/15/2021

Note: For an interactive map, please refer to the COGCC GIS Online map tool at: https://cogcc.state.co.us/maps.html#/gisonline; for up to date source maps and data, contact CPW



This product is produced and distributed by: Colorado Parks & Wildlife, GIS Section 6060 Broadway Denver, CO 80216.



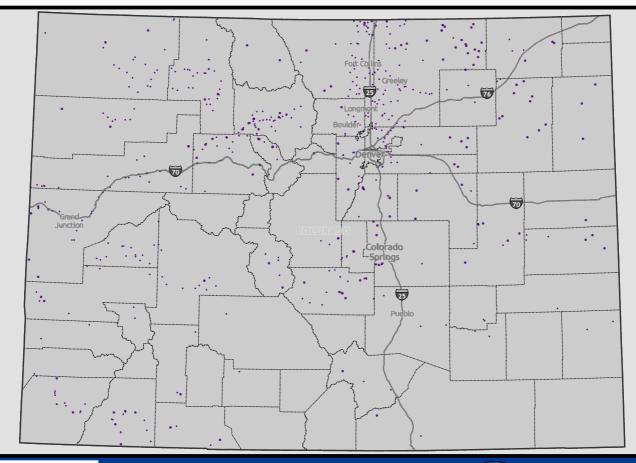


Appendix VII. High Priority Habitat Maps All 1202.c 1/15/2021

Note: For an interactive map, please refer to the COGCC GIS Online map tool at: https://cogcc.state.co.us/maps.html#/gisonline; for up to date source maps and data, contact CPW



This product is produced and distributed by: Colorado Parks & Wildlife, GIS Section 6060 Broadway Denver, CO 80216.



Raptors 1202C

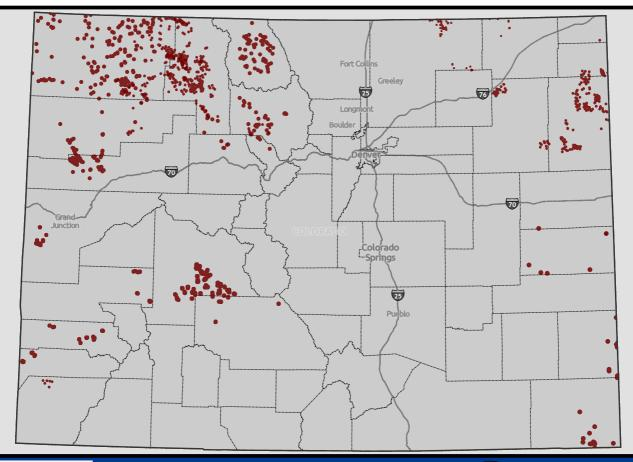
The buffer distances as stated in the COGCC Rules are not precisely scaled as symbolized on this statewide map and are provided for representational and reference purposes only.

Appendix VII. High Priority Habitat Maps Raptors 1202.c 1/15/2021

Note: For an interactive map, please refer to the COGCC GIS Online map tool at: https://cogcc.state.co.us/maps.html#/gisonline; for up to date source maps and data, contact CPW



This product is produced and distributed by: Colorado Parks & Wildlife, GIS Section 6060 Broadway Denver, CO 80216.



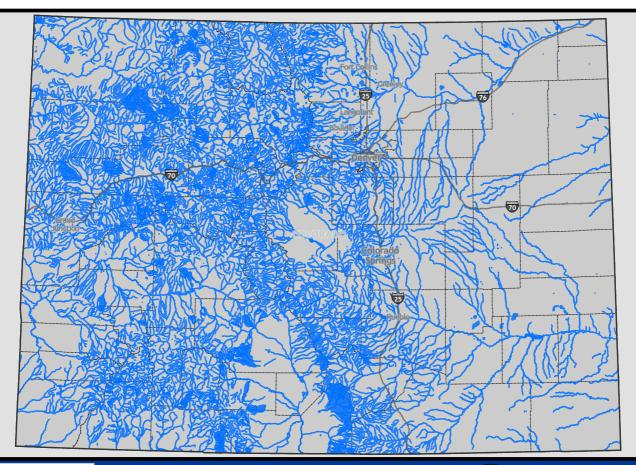



Appendix VII. High Priority Habitat Maps Grouse 1202.c 1/15/2021

Note: For an interactive map, please refer to the COGCC GIS Online map tool at: https://cogcc.state.co.us/maps.html#/gisonline; for up to date source maps and data, contact CPW



This product is produced and distributed by: Colorado Parks & Wildlife, GIS Section 6060 Broadway Denver, CO 80216.



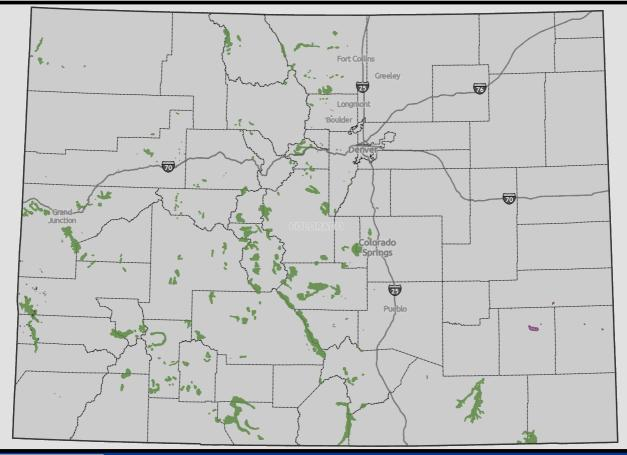


Appendix VII. High Priority Habitat Maps Aquatic 1202.c 1/15/2021

Note: For an interactive map, please refer to the COGCC GIS Online map tool at: https://cogcc.state.co.us/maps.html#/gisonline; for up to date source maps and data, contact CPW



This product is produced and distributed by: Colorado Parks & Wildlife, GIS Section 6060 Broadway Denver, CO 80216.



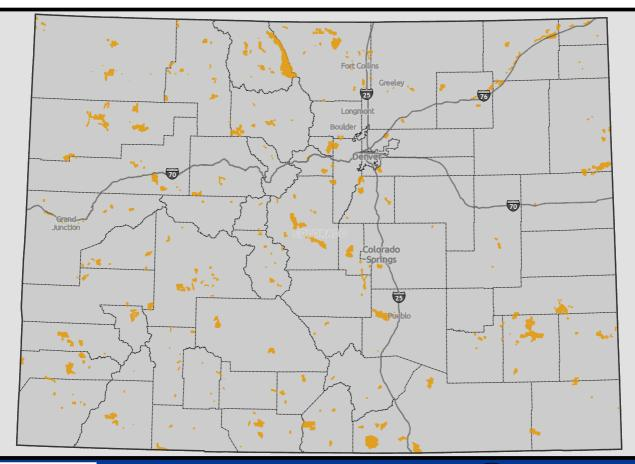


Appendix VII. High Priority Habitat Maps Other Wildlife 1202.c 1/15/2021

Note: For an interactive map, please refer to the COGCC GIS Online map tool at: https://cogcc.state.co.us/maps.html#/gisonline; for up to date source maps and data, contact CPW



This product is produced and distributed by: Colorado Parks & Wildlife, GIS Section 6060 Broadway Denver, CO 80216.



CPW State Parks & State Wildlife Areas

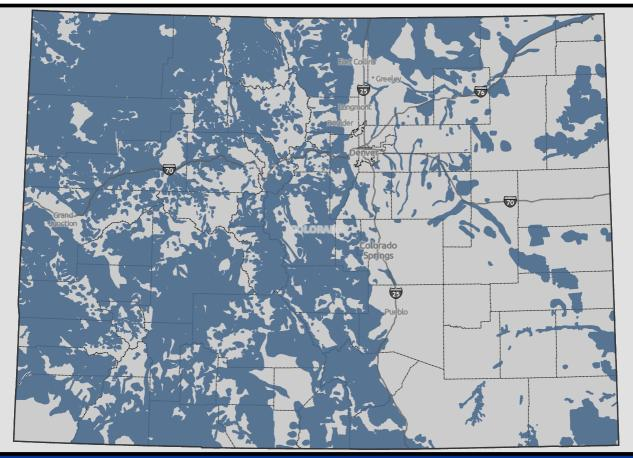
The buffer distances as stated in the COGCC Rules are not precisely scaled as symbolized on this statewide map and are provided for representational and reference purposes only.

Appendix VII. High Priority Habitat Maps CPW Owned Properties 1202.c 1/15/2021

Note: For an interactive map, please refer to the COGCC GIS Online map tool at: https://cogcc.state.co.us/maps.html#/gisonline; for up to date source maps and data, contact CPW



This product is produced and distributed by: Colorado Parks & Wildlife, GIS Section 6060 Broadway Denver, CO 80216.



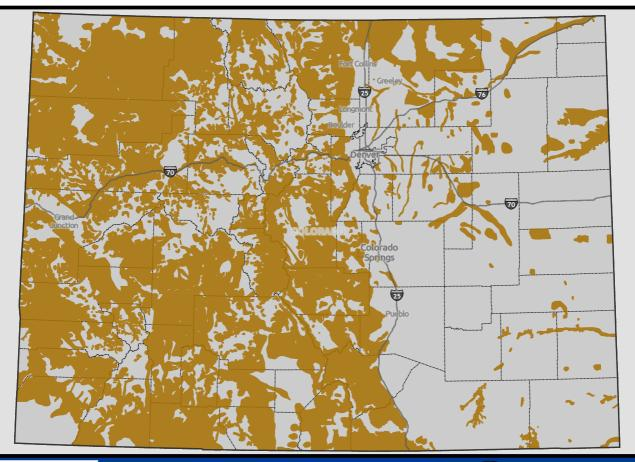


Appendix VII. High Priority Habitat Maps All 1202.d 1/15/2021

Note: For an interactive map, please refer to the COGCC GIS Online map tool at: https://cogcc.state.co.us/maps.html#/gisonline; for up to date source maps and data, contact CPW



This product is produced and distributed by: Colorado Parks & Wildlife, GIS Section 6060 Broadway Denver, CO 80216.



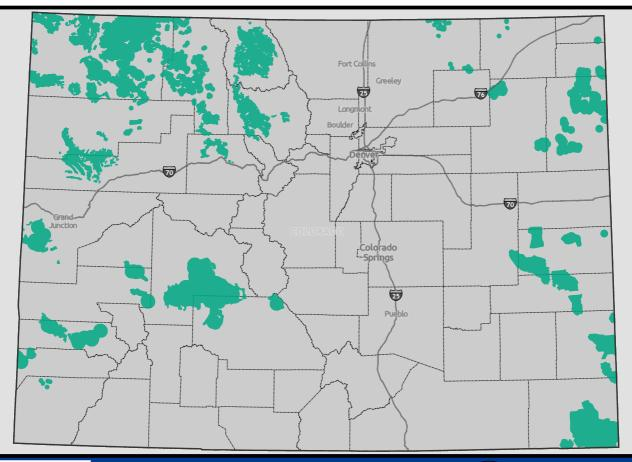


Appendix VII. High Priority Habitat Maps Big Game 1202.d 1/15/2021

Note: For an interactive map, please refer to the COGCC GIS Online map tool at: https://cogcc.state.co.us/maps.html#/gisonline; for up to date source maps and data, contact CPW



This product is produced and distributed by: Colorado Parks & Wildlife, GIS Section 6060 Broadway Denver, CO 80216.





Appendix VII. High Priority Habitat Maps Grouse 1202.d 1/15/2021

Note: For an interactive map, please refer to the COGCC GIS Online map tool at: https://cogcc.state.co.us/maps.html#/gisonline; for up to date source maps and data, contact CPW



This product is produced and distributed by: Colorado Parks & Wildlife, GIS Section 6060 Broadway Denver, CO 80216.